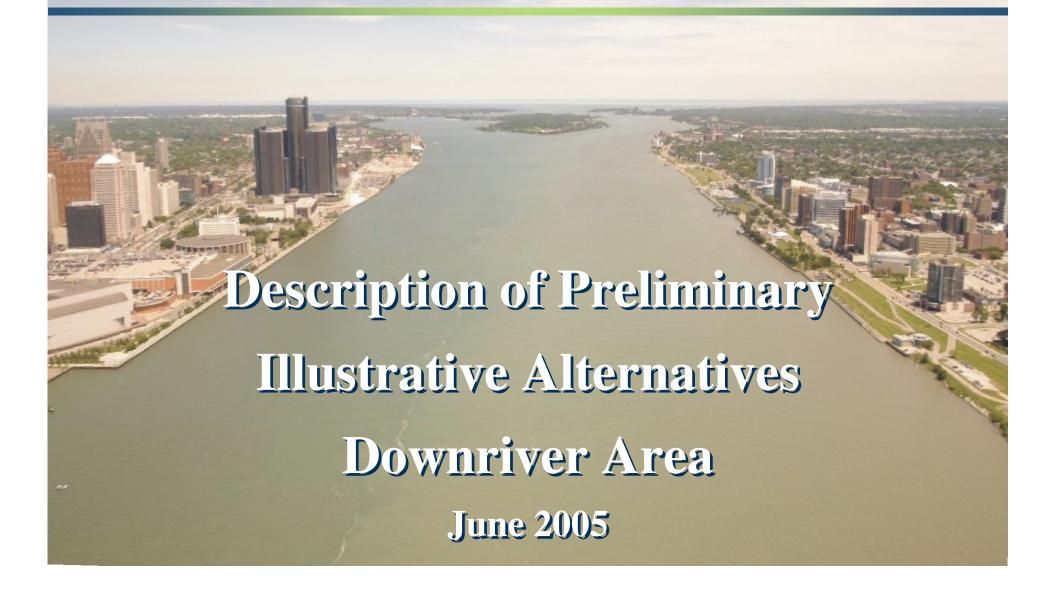
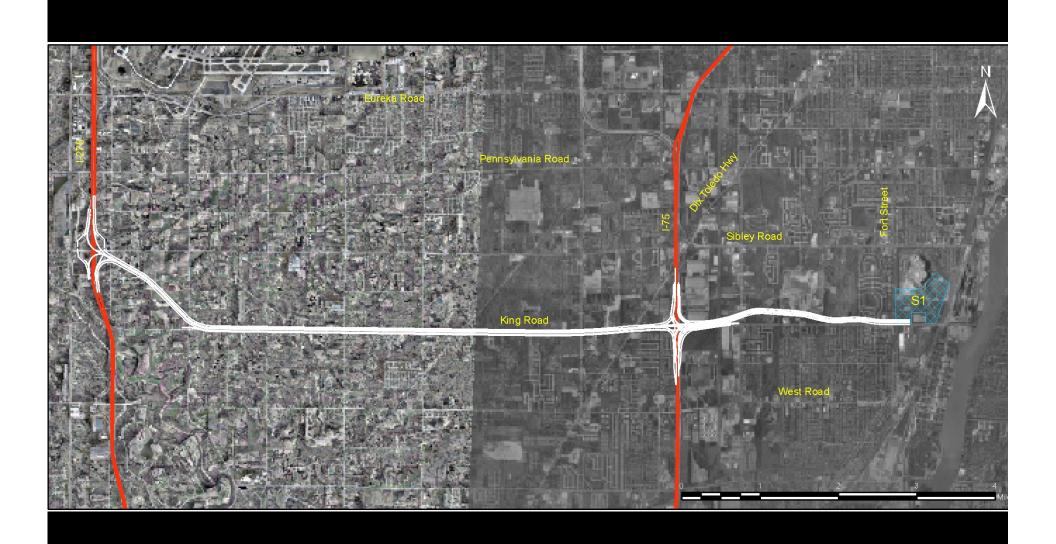
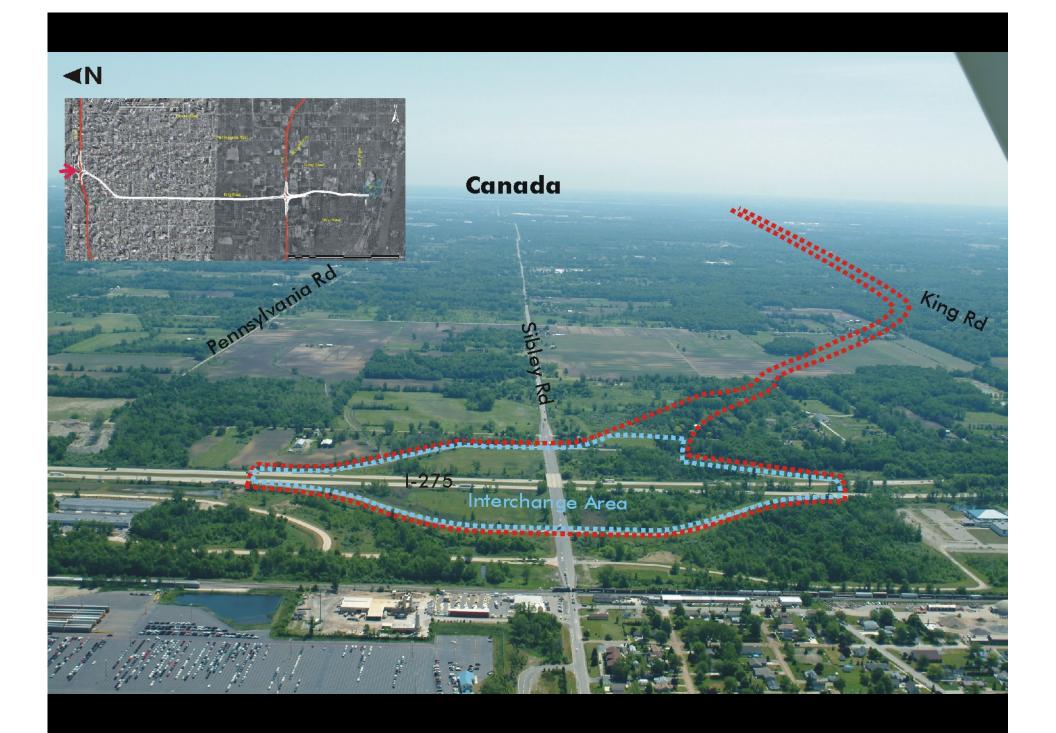
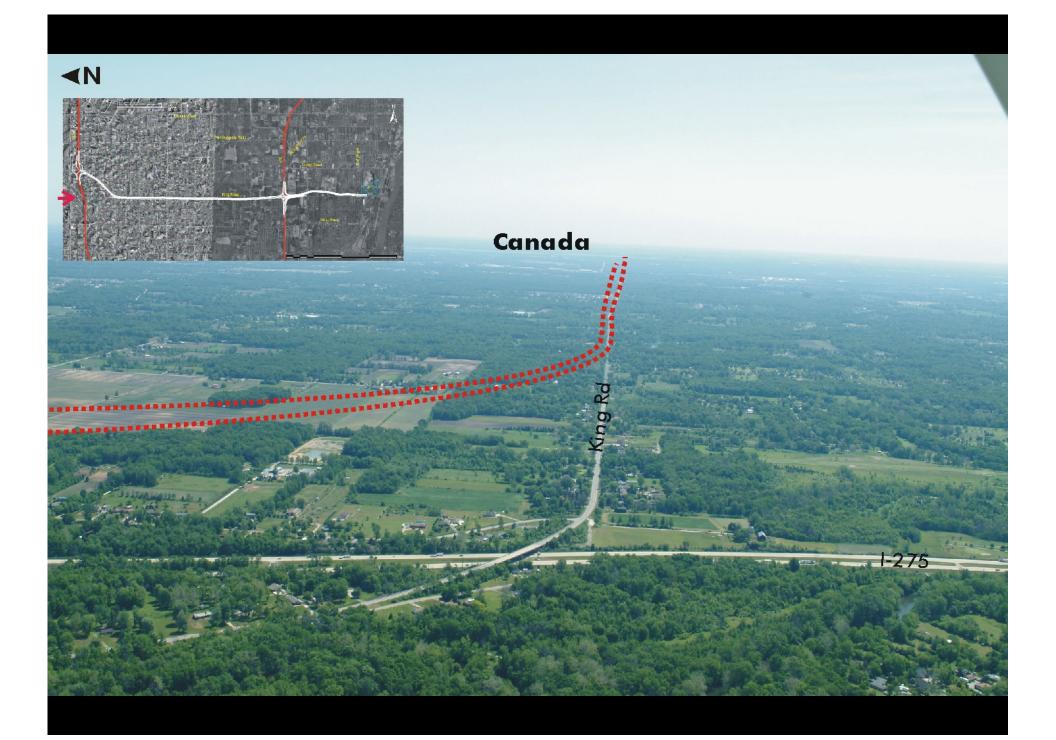
The Detroit River International Crossing Study

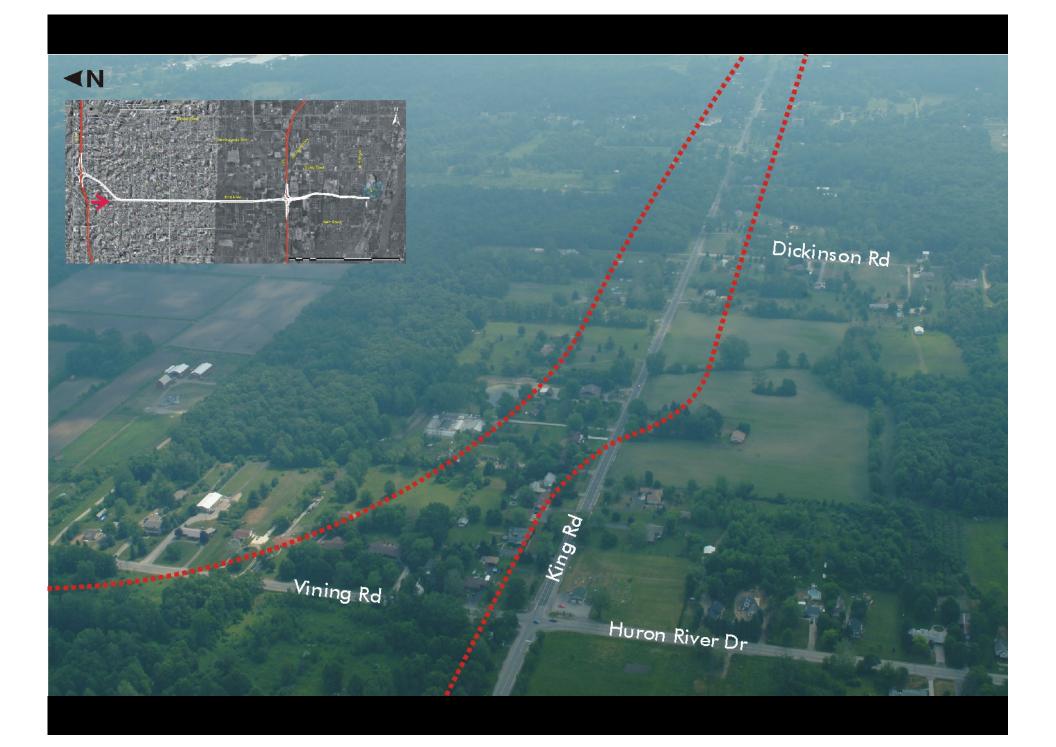


S1 King: I-275 to Plaza



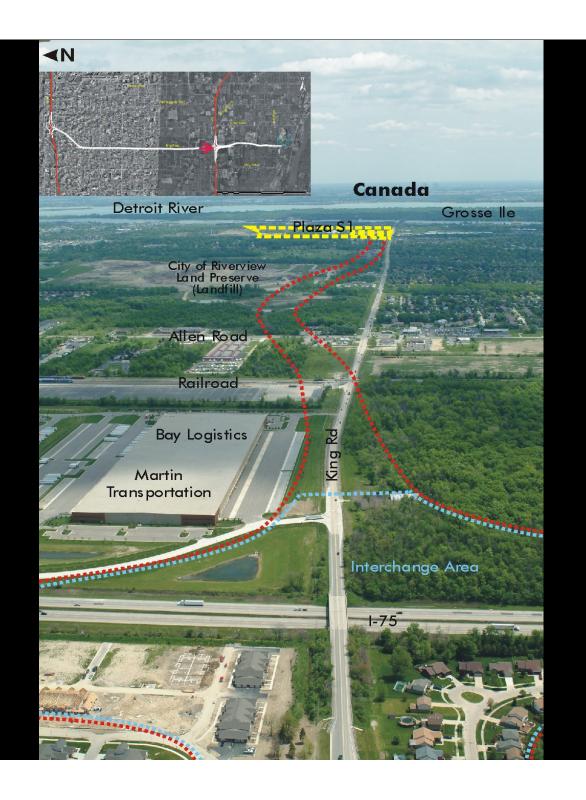




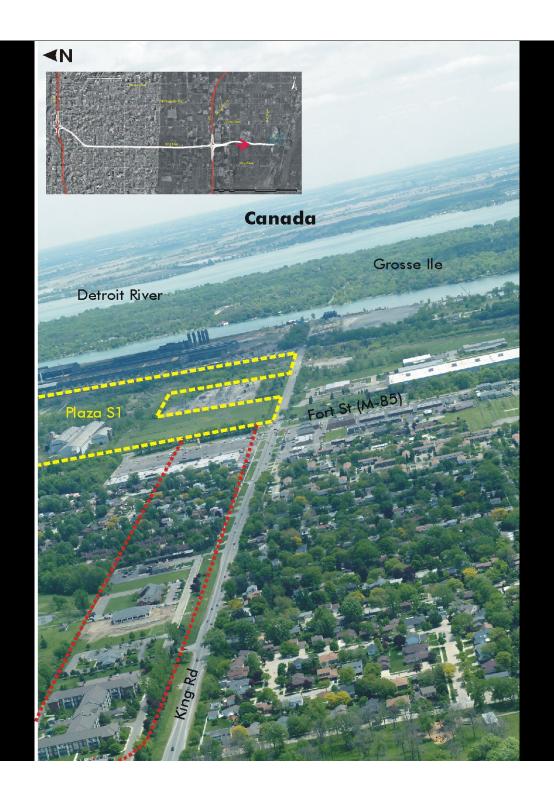


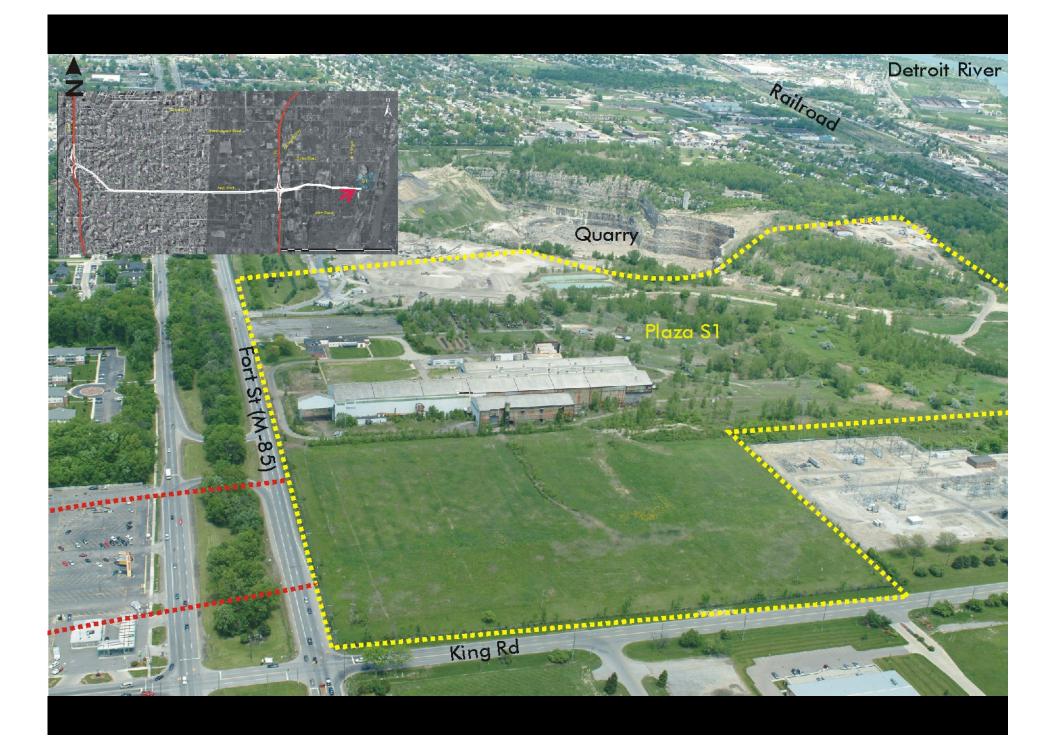
































QUARRY ON NORTH SIDE OF KING ROAD

S1- POTENTIAL PLAZA SITE

DETROIT RIVER INTERNATIONAL CROSSING

Location: Northeast corner of Fort Street and King Road, City of Trenton Plaza Size: Approximately 173 acres

This site consists primarily of access mosts and staging areas which service the active limestone quarry to cated immediately to the north. (The active quarry is not closed in this analysis.) An active electric power facility is located on the sanglesis of the subject site. A large, accarring that building is located on the vest side of the site, east of Fort Street. There are four active nat the sand an above grade electric harantesion line on the east side of the site. A single family residential area with a school, a park, and three places of worship are located to the northeast of the site. This neighborhood is buffered from the subject site by a wooded, natural area.

On the south side of King Road, across from the subject site is a large office building and an open field. The west side of Fort Street consists of a single family residential development and commercial development. The later being a function of major intersections.





LEGEND	
B Garde	P Parks
FA Federal	SEN Senior Services
L Laundromet	AA Avoidance Area
M Numum	CTYH CityHall
PW Places of Worship	HMLS Homeless Shelter
SHOP Shopping	MED Medical Fadily
TPP Thic Party Places	PS Police Station
CEM Cemetery	SC School
FS Fire Stations	OA OpportunityArea
IB Ubrary	



THE CORRADINO GROUP



S2 King: I-275 to Plaza

